Ubiquitous Tracking

martin.bauer@in.tum.de



Ubiquitous Tracking Martin Bauer Oberseminar Augmented Reality



What we have

- GPS, but only outside
- ART DTrack, but only in the Lab
- AR Toolkit, but only with Line-of-Sight
- Gyroscope, but only with some drift
- Compass, but only with distortions







What we want

- Know the position (and orientation)
 - anytime
 - anywhere
 - as accurate as possible
- Don't care about Coordinate Systems





- A Firefighter comes to an emergency site
- He uses his wearable computer and Head-Mounted-Display for Navigation inside the building
- He rescues the injured person





- A Firefighter comes to an emergency site
- He uses his wearable computer and Head-Mounted-Display for Navigation inside the building
- He rescues the injured person





20. Mai 2003

- Truck is tracked by GPS
- Firefighters are tracked from the truck using ultrawideband technique
- Building has a centralized • fire alarm system smoke detectors are networked and location in the building is known

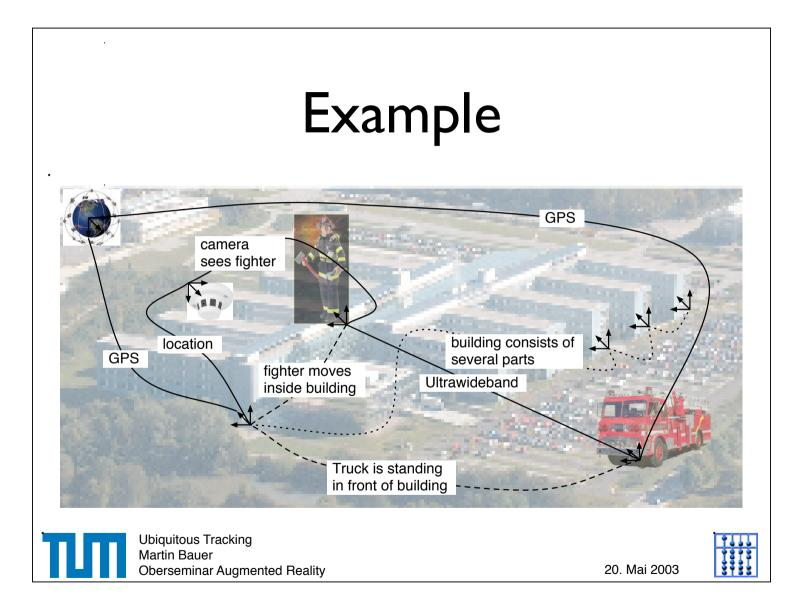




...but all use different coordinate systems

- GPS is relative to some earth-centric reference ellipsoid
- Ultrawideband is relative to emitter
- Pedometer, gyroscope relative to "nothing"
- smoke detector locations relative to some building coordinate system
- building coordinates relative to somewhere



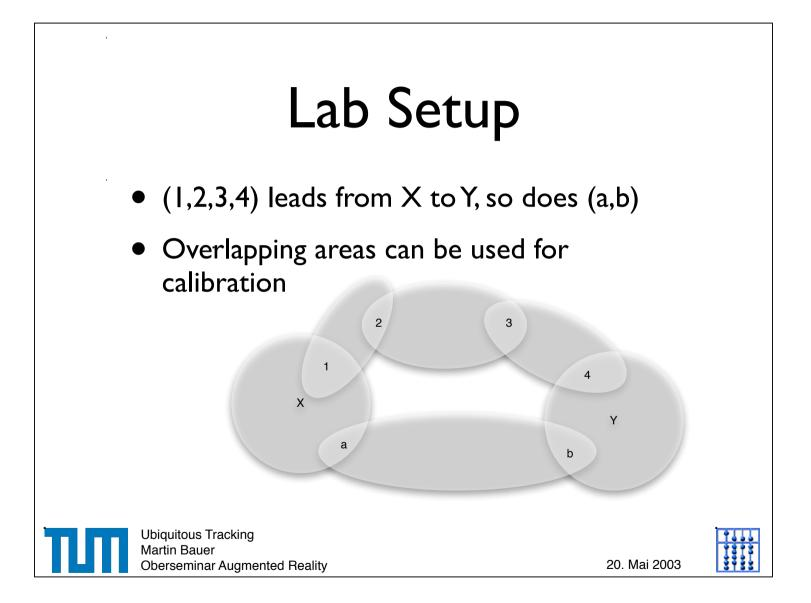


Problems

- There is no time (no resources) for manual adjustment
- manual adjustment is tedious and error-prone
- centralized systems tend to be outdated — and therefore useless
- multiple users want different coordinate systems



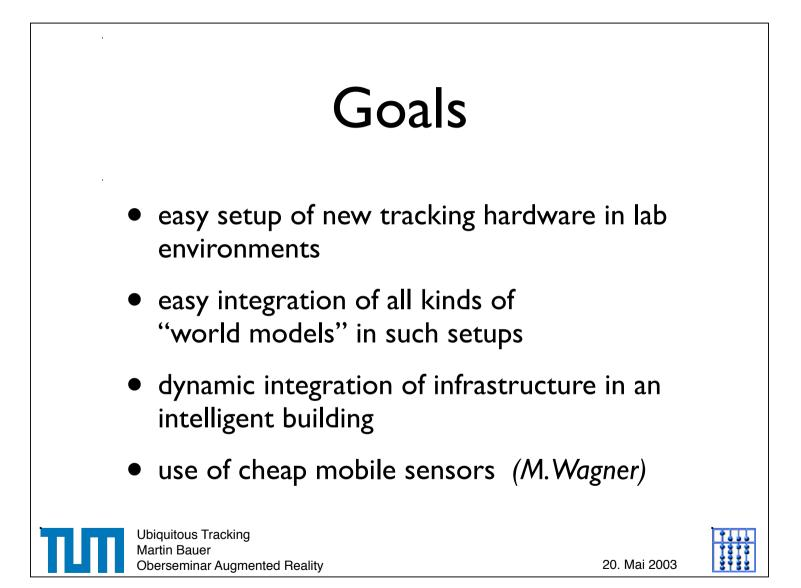
Ubiquitous Tracking Martin Bauer Oberseminar Augmented Reality



Some Definitions

- Pose estimation is the determination of the relative position and orientation of an object at a given time, relative to a reference coordinate system. In general, this is a repeating process, since it can be assumed that the object is moving.
- *Tracking* is the continuous pose estimation of one (or more) objects.
- **Calibration** is the estimation of fixed (but unknown) properties of the tracking system, including coordinate transformations, external and internal camera parameters






Software Architecture

The Dwarf-Framework makes it easy to:

- integrate new tracking hardware
- communicate between components
- plug hardware in & out
- use mobile setups (even on handheld computers)





Proposed Solution

- in overlapping areas, gather information from multiple sensors
- compute best fit for coordinate transformation
- use global optimization techniques when circles are encountered
- use cheap wearable sensores to bridge between tracked areas



Ubiquitous Tracking Martin Bauer Oberseminar Augmented Reality 2 3 1 4 x y a b



Calibration

- Calibration is solved:
 - For display calibration, use SPAAM
 - For object calibration, see Calibration requirements and procedures for a monitor-based augmented reality system. [Tuceryan, et.al., 1995]
- Really?



Ubiquitous Tracking Martin Bauer Oberseminar Augmented Reality

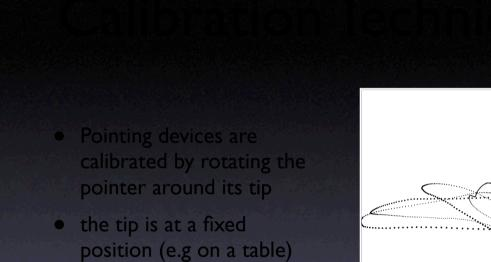


- Objects can be calibrated using a (small) set of corresponding points on the real object as well as the virtual model
- a pointing device is needed to identify the points
- how do we calibrate the calibration device...?





20. Mai 2003



• the measurements give a system of equation that can be solved in a least squares manner

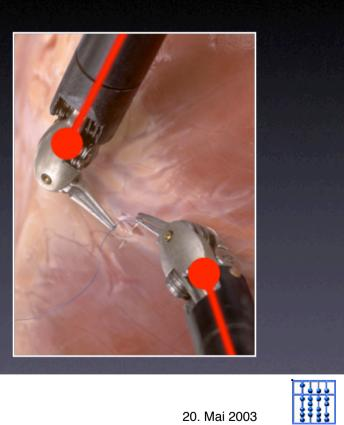


Ubiquitous Tracking Martin Bauer Oberseminar Augmented Reality

20. Mai 2003

• how do we get the

- what about objects that cannot be rotated around its tip?
- what if we cannot rotate the device due to mechanical constraints?





Ubiquitous Tracking Martin Bauer Oberseminar Augmented Reality

Diplomarbeiten

- Calibration of virtual cameras for Dwarf
- Intra-operational augmented reality enhanced port placement in minimal invasive heart surgery.
- Navigation for the endoscopic placement of a stent for the treatment of thoracic aortic aneurisma.



Calibration of virtual cameras for Dwarf

- Implementation of the SPAAM algorithms with minor extensions
- Ideas for the calibration of video-see-through laptops and other display devices






Ubiquitous Tracking Martin Bauer Oberseminar Augmented Reality



invasive heart surgery.

- Augmentation of live video with preoperative CT scans and tracked robot arms.
- Calibration of the • teleoperator, CT scans, body, etc.







Navigation for the endoscopic placement of a stent for the treatment of thoracic aortic aneurisma.

- Augmentation of preoperative MRI scans with intraoperative X-Ray images
- 2D/3D registration of X-Ray and CT data





Ubiquitous Tracking Martin Bauer Oberseminar Augmented Reality

20. Mai 2003

Next Steps

- build Dwarf components for calibration
 - Display calibration
 - Object calibration
 - Coordinate system calibration
- build Dwarf components for tracking
- build Dwarf components for the combination of different trackers

